

## Provincial Policy Statement (2005): "Intensification" and "Residential Intensification" Policies

February 2007



### Provincial Policy Statement (2005): "Intensification" and "Residential Intensification" Policies

Part V: Policies

#### **1.0 Building Strong Communities**

# **1.1 Managing and Directing Land Use to Achieve Efficient Development and Land Use Patterns**

**1.1.2** Sufficient land shall be made available through *intensification* and *redevelopment* and, if necessary, *designated growth areas*, to accommodate an appropriate range and mix of employment opportunities, housing and other land uses to meet projected needs for a time horizon of up to 20 years. However, where an alternate time period has been established for specific areas of the Province as a result of a provincial planning exercise or a *provincial plan*, that time frame may be used for municipalities within the area.

#### 1.1.3 Settlement Areas

1.1.3.1 *Settlement areas* shall be the focus of growth and their vitality and regeneration shall be promoted.

1.1.3.2 Land use patterns within *settlement areas* shall be based on:

- a. densities and a mix of land uses which:
  - 1. efficiently use land and resources;
  - 2. are appropriate for, and efficiently use, the *infrastructure* and *public service facilities* which are planned or available, and avoid the need for their unjustified and/or uneconomical expansion; and
  - 3. minimize negative impacts to air quality and climate change, and promote energy efficiency in accordance with policy 1.8; and
- b. a range of uses and opportunities for *intensification* and *redevelopment* in accordance with the criteria in policy 1.1.3.3.

1.1.3.3 Planning authorities shall identify and promote opportunities for *intensification* and *redevelopment* where this can be accommodated <u>taking into account existing</u> <u>building stock or areas</u>, including *brownfield sites*, and the availability of suitable existing or planned *infrastructure* and *public service facilities* required to accommodate projected needs.

*Intensification* and *redevelopment* shall be directed in accordance with the policies of Section 2: Wise Use and Management of Resources and Section 3: Protecting Public Health and Safety.

1.1.3.4 Appropriate development standards should be promoted which facilitate *intensification, redevelopment* and compact form, while maintaining appropriate levels of public health and safety. (See also 1.4.3.(e))

1.1.3.5 Planning authorities shall establish and implement minimum targets for *intensification* and *redevelopment* within built-up areas. However, where provincial targets are established through *provincial plans*, the provincial target shall represent the minimum target for affected areas. [Note to text: See GTAA Growth Plan]

1.1.3.6 Planning authorities shall establish and implement phasing policies to ensure that specified targets for *intensification* and *redevelopment* are achieved prior to, or concurrent with, new development within *designated growth areas*.

1.1.3.9 A planning authority may identify a *settlement area* or allow the expansion of a *settlement area* boundary only at the time of a *comprehensive review* and only where it has been demonstrated that:

- a. sufficient opportunities for growth are not available through *intensification*, *redevelopment* and *designated growth areas* to accommodate the projected needs over the identified planning horizon;
- b. the *infrastructure* and *public service facilities* which are planned or available are suitable for the development over the long term and protect public health and safety;
- c. in prime agricultural areas:
  - 1. the lands do not comprise *specialty crop areas*;

2. there are no reasonable alternatives which avoid *prime agricultural areas*; and 3. there are no reasonable alternatives on lower priority agricultural lands in *prime agricultural areas*; and

d. impacts from new or expanding *settlement areas* on agricultural operations which are adjacent or close to the *settlement area* are mitigated to the extent feasible.

In determining the most appropriate direction for expansions to the boundaries of *settlement areas* or the identification of a *settlement area* by a planning authority, a planning authority shall apply the policies of Section 2: Wise Use and Management of Resources and Section 3: Protecting Public Health and Safety.



#### **1.2** Coordination

**1.2.2** Where planning is conducted by an upper-tier municipality, the upper-tier municipality in consultation with lower-tier municipalities shall:

- a. identify, coordinate and allocate population, housing and employment projections for lower-tier municipalities. Allocations and projections by upper-tier municipalities shall be based on and reflect *provincial plans* where these exist;
- b. identify areas where growth will be directed, including the identification of nodes and the corridors linking these nodes;
- c. identify targets for *intensification* and *redevelopment* within all or any of the lower-tier municipalities, including minimum targets that should be met before expansion of the boundaries of *settlement areas* is permitted in accordance with policy 1.1.3.9;
- d. where transit corridors exist or are to be developed, identify density targets for areas adjacent or in proximity to these corridors, including minimum targets that should be met before expansion of the boundaries of *settlement areas* is permitted in accordance with policy 1.1.3.9; and
- e. identify and provide policy direction for the lower-tier municipalities on matters that cross municipal boundaries.

#### **1.4 Housing**

**1.4.1** To provide for an appropriate range of housing types and densities required to meet projected requirements of current and future residents of the *regional market area* identified in policy 1.4.3, planning authorities shall:

- a. maintain at all times the ability to accommodate residential growth for a minimum of 10 years through *residential intensification* and *redevelopment* and, if necessary, lands which are *designated and available* for residential development; and
- b. maintain at all times where new development is to occur, land with servicing capacity sufficient to provide at least a 3 year supply of residential units available through lands suitably zoned to facilitate *residential intensification* and *redevelopment*, and land in draft approved and registered plans.

**1.4.3** Planning authorities shall provide for an appropriate range of housing types and densities to meet projected requirements of current and future residents of the *regional market area* by:



- a. establishing and implementing minimum targets for the provision of housing which is *affordable* to *low and moderate income households*. However, where planning is conducted by an upper-tier municipality, the upper-tier municipality in consultation with the lower-tier municipalities may identify a higher target(s) which shall represent the minimum target(s) for these lower-tier municipalities;
- b. permitting and facilitating:
  1. all forms of housing required to meet the social, health and well-being requirements of current and future residents, including *special needs* requirements; and
  2. all forms of *residential intensification* and *redevelopment* in accordance with policy 1.1.3.3;
- c. directing the development of new housing towards locations where appropriate levels of *infrastructure* and *public service facilities* are or will be available to support current and projected needs;
- d. promoting densities for new housing which efficiently use land, resources, *infrastructure* and *public service facilities*, and support the use of alternative transportation modes and public transit in areas where it exists or is to be developed; and
- e. establishing development standards for *residential intensification, redevelopment* and new residential development which minimize the cost of housing and facilitate compact form, while maintaining appropriate levels of public health and safety.

#### **1.6 Infrastructure and Public Service Facilities**


#### 1.6.4 Sewage and Water

1.6.4.2 *Municipal sewage services* and *municipal water services* are the preferred form of servicing for *settlement areas*. *Intensification* and *redevelopment* within *settlement areas* on existing *municipal sewage services* and *municipal water services* should be promoted, wherever feasible.

#### 4.0 Implementation and Interpretation

**4.1** This Provincial Policy Statement applies to all applications, matters or proceedings commenced on or after March 1, 2005.

**4.2** In accordance with Section 3 of the *Planning Act*, as amended by the Strong *Communities (Planning Amendment) Act, 2004*, a decision of the council of a municipality, a local board, a planning board, a minister of the Crown and a ministry,



board, commission or agency of the government, including the Municipal Board, in respect of the exercise of any authority that affects a planning matter, "shall be consistent with" this Provincial Policy Statement.

Comments, submissions or advice that affect a planning matter that are provided by the council of a municipality, a local board, a planning board, a minister or ministry, board, commission or agency of the government "shall be consistent with" this Provincial Policy Statement.

**4.3** This Provincial Policy Statement shall be read in its entirety and all relevant policies are to be applied to each situation.

**4.4** In implementing the Provincial Policy Statement, the Minister of Municipal Affairs and Housing may take into account other considerations when making decisions to support strong communities, a clean and healthy environment and the economic vitality of the Province.

**4.5** The official plan is the most important vehicle for implementation of this Provincial Policy Statement.

Comprehensive, integrated and long-term planning is best achieved through municipal official plans. Municipal official plans shall identify provincial interests and set out appropriate land use designations and policies. Municipal official plans should also coordinate cross-boundary matters to complement the actions of other planning authorities and promote mutually beneficial solutions.

Municipal official plans shall provide clear, reasonable and attainable policies to protect provincial interests and direct development to suitable areas.

In order to protect provincial interests, planning authorities shall keep their official plans up-to-date with this Provincial Policy Statement. The policies of this Provincial Policy Statement continue to apply after adoption and approval of a municipal official plan.

**4.6** The policies of this Provincial Policy Statement represent minimum standards. This Provincial Policy Statement does not prevent planning authorities and decision-makers from going beyond the minimum standards established in specific policies, unless doing so would conflict with any policy of this Provincial Policy Statement.

**4.7** A wide range of legislation and regulations may apply to decisions with respect to *Planning Act* applications. In some cases, a *Planning Act* proposal may also require approval under other legislation or regulation.



**4.8** In addition to land use approvals under the *Planning Act, infrastructure* may also require approval under other legislation and regulations, including the *Environmental Assessment Act*; the *Canadian Environmental Assessment Act, 1992*; the *Environmental Protection Act*; the *Ontario Energy Board Act, 1998*; the *Ontario Water Resources Act*; the *Conservation Authorities Act*; the *Ontario Heritage Act*; and the *Safe Drinking Water Act, 2002*. An environmental assessment process may be applied to new infrastructure and modifications to existing infrastructure under applicable legislation.

**4.9** *Provincial plans* shall take precedence over policies in this Provincial Policy Statement to the extent of any conflict. Examples of these are plans created under the *Niagara Escarpment Planning and Development Act* and the *Oak Ridges Moraine Conservation Act, 2001*.

**4.10** The Province, in consultation with municipalities, other public bodies and stakeholders shall identify performance indicators for measuring the effectiveness of some or all of the policies. The Province shall monitor their implementation, including reviewing performance indicators concurrent with any review of this Provincial Policy Statement.


**4.11** Municipalities are encouraged to establish performance indicators to monitor the implementation of the policies in their official plans.

#### 6.0 Definitions

#### Comprehensive review: means

a) for the purposes of policies 1.1.3.9 and 1.3.2, an official plan review which is initiated by a planning authority, or an official plan amendment which is initiated or adopted by a planning authority, which:

- 1. is based on a review of population and growth projections and which reflect projections and allocations by upper-tier municipalities and provincial plans, where applicable; considers alternative directions for growth; and determines how best to accommodate this growth while protecting provincial interests;
- 2. utilizes opportunities to accommodate projected growth through intensification and redevelopment;
- 3. confirms that the lands to be developed do not comprise specialty crop areas in accordance with policy 2.3.2;
- 4. is integrated with planning for infrastructure and public service facilities; and



5. considers cross-jurisdictional issues.

b) for the purposes of policy 1.1.5, means a review undertaken by a planning authority or comparable body which:

- 1. addresses long-term population projections, infrastructure requirements and related matters;
- 2. confirms that the lands to be developed do not comprise specialty crop areas in accordance with policy 2.3.2; and

considers cross-jurisdictional issues.

#### Intensification:

means the development of a property, site or area at a higher density than currently exists through:

- a. redevelopment, including the reuse of brownfield sites;
- b. the development of vacant and/or underutilized lots within previously developed areas;
- c. infill development; and
- d. the expansion or conversion of existing buildings.


#### **Residential intensification:**

means intensification of a property, site or area which results in a net increase in residential units or accommodation and includes:

- a. redevelopment, including the redevelopment of brownfield sites;
- b. the development of vacant or <u>underutilized lots</u> within previously developed areas;
- c. infill development;
- d. the conversion or expansion of existing industrial, commercial and institutional buildings for residential use; and
- e. the conversion or expansion of existing residential buildings to create new residential units or accommodation, including accessory apartments, secondary suites and rooming houses.

#### Wood Bull Editorial Note:

The PPS (2005) does not contain a definition of "infill" "infilling" or "infill development"



In the PPS(1996/7) the terms "infill", "infilling" and "infill development" were not defined but the term "residential infilling" was defined as follows:

"Residential Infilling" means the creation of a residential lot between two existing non-farm residences which are on separated lots of a similar size and which are situated on the same side of a road and are not more than 100 metres apart

Furthermore, the term "residential intensification" was defined as follows in the PPS (1996/97):

"means the creation of new residential units or accommodation in existing buildings or on previously developed, serviced land and includes infill, accessory apartments and rooming houses".